TSX-V: ABM

ABEN

MINERALS LTD.

DECEMBER 2023 | www.abenminerals.com

Forward Looking Statement

Some of the statements in this document may be deemed to be "forward-looking statements". All statements in this document, other than statements of historical facts, that address events or developments that management of the Company expects, are forward-looking statements. Although reasonable assumptions, such statements are not guarantees of future performance and actual results or developments may differ materially from those in the forward-looking statements. The Company undertakes no obligation to update these forward-looking statements if management's beliefs, estimates or opinions, or other factors, should change. Factors that could cause actual results to differ materially from those in the forward-looking statements, include market prices, exploration and development successes, continued availability of capital and financing, and general economic, market or business conditions. Please see the public filings of the Company at www.sedar.com for further information.

Cornell McDowell, P.Geo Qualified Person (QP)

Aben's Vice President of Exploration is the Qualified Person as defined by National Instrument 43-101 and has reviewed and approved the technical information in this presentation.

Capital Structure

SHARE STRUCTURE & FUNDING

On April 19th, 2023

Shares Outstanding 18.7 Million

Full Diluted Shares 23.7 Million

Recent Share Price CAD \$0.075

Market Capitalization CAD \$1.4 Million

ABN ABNAF E2L2



Management & Directors

Riley Trimble

Director, President & CEO

James G. Pettit

Director, Chairman

► Timothy Termuende P.Geo.

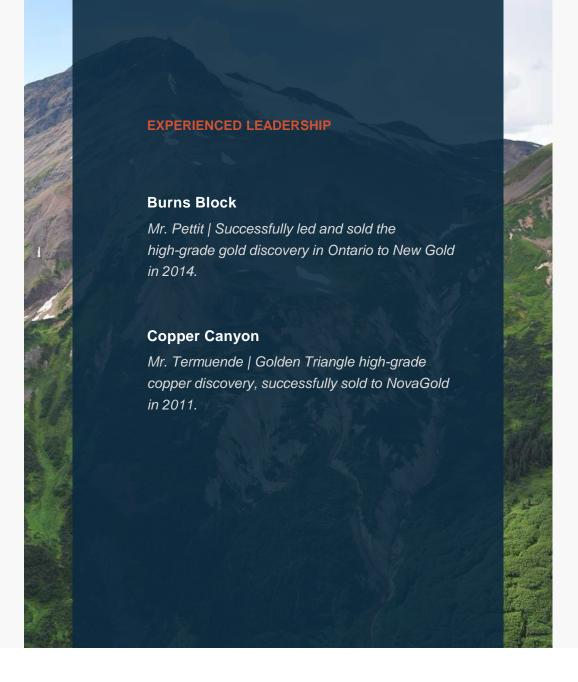
Director

► Cornell McDowell P.Geo.

Vice President of Exploration, QP

Don Huston

Director

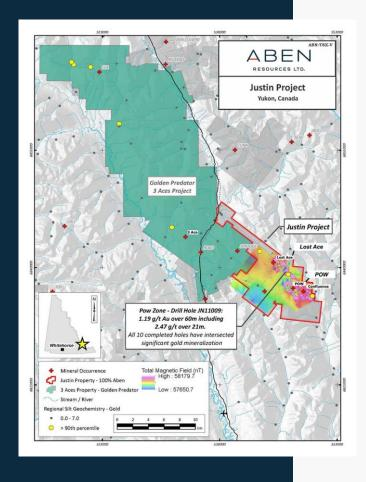


Opportunity

O 1

Justin





Aben's flagship Yukon property has the potential to host both high-grade and bulk-tonnage gold zones within three different styles of mineralization.

18,314 ACRES

- ► 100% Ownership
- Located southeast Yukon
- Adjacent to Seabridge Gold's 3 Aces Project

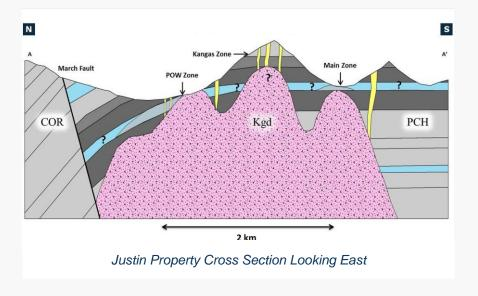
4,000 METRES OF DRILLING

- ▶ 19 drill holes total
- 10 holes successfully intersecting gold mineralization

Project Mineralization

Wide-spread mineralization across a trending anomaly measuring 3.5 km long and 0.5 km wide encompassing the Confluence, Main, Kangas and POW Zones.

- POW Zone drilling resulted in greenfields Intrusion related Gold System (IGS) discovery.
- Proximity of two distinct mineralization styles highlights potential of older orogenic style of mineralization to be incorporated into younger Cretaceous intrusion related mineralization.





High grade gold samples collected within 20 metres from previous 2017 gold grain bulk sample was taken

Opportunity

02

Forrest Kerr

GOLDEN TRIANGLE, BC

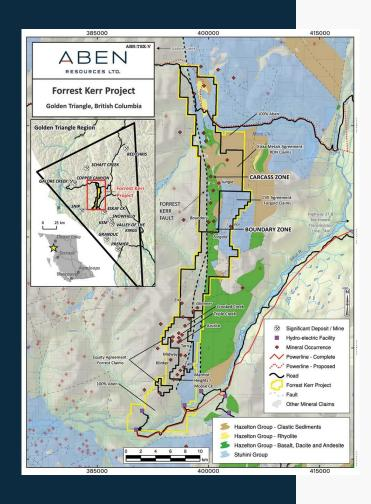


BC's Golden Triangle

- Strong Gold Market
- Historical Success
- Geological Opportunities
- New Infrastructure







Aben's property, a high-grade gold discovery located in the heart of a world-class gold district.

23.397 HECTARES

- Direct road access
- Existing power line infrastructure

30,000 METRES OF HISTORIC DRILLING ON THE PROPERTY

- ▶ 175 drill holes
- ► 19,358 soil samples
- 2,175 rock samples
- ► 500 slit samples

NEIGHBOURING SUCCESS

- GT Gold and Galore
 Creek to our North
- Skeena Resource's Snip and Eskay Creek to our South
- Region is host to many past and producing discoveries

23,000 METRES OF DRILLING SINCE 2017

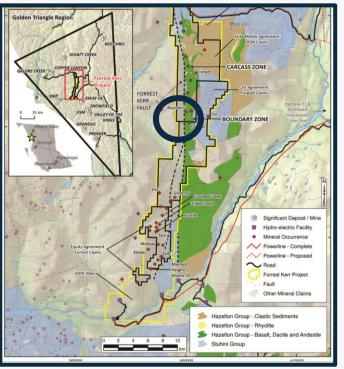
- ▶ 72 drill holes
- ▶ \$6.6m CAD spent to date

North Boundary

Main mineralized core at North Boundary is outlined within the red dashed ellipse, located at the intersection of the NE directed Blind Fault and the NNW Nelson Creek Fault Zone.

Polymetallic mineralization is found at the point of flexure where the dominant north trending lithologies and fault structures have been deflected toward the NE.






North Boundary Mineralization and Magnetics **North Boundary core** 6311000 Nelson Creek fault zone 6310500 ABEN

North Boundary Location

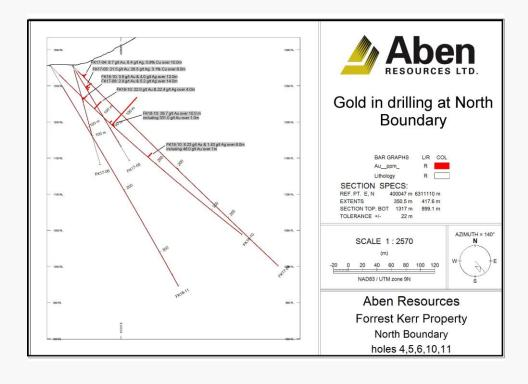
Main Mineralization Core at North Boundary

NORTH BOUNDARY

The strongest gold mineralization thus far discovered is along a SE-NW panel of Hazelton rock at the margins of a magnetic high.



Drill Hole	Dip	Depth (m)	From (m)	To (m)	Length (m)	Gold (g/t)	Silver (g/t)	Copper (%)
FK17-04	Entire Hole		10.0	397.0	387.0	0.26	-	-
— Including			16.0	26.0	10.0	6.70	6.36	.90
			10.0	63.0	53.0	1.5	2.0	.23
			18.0	21.0	3.0	18.9	16.6	2.2
			154.0	170.0	16.0	.07	2.1	-
			193.0	207.0	14.0	1.1	2.8	.02
FK17-05	140/-60	152	8.0	130.0	122.0	1.20	1.80	.21
— Including			29.0	67.0	38.0	3.60	5.10	.58
			33.0	45.0	12.0	10.9	14.6	1.50
			33.0	39.0	6.0	21.5	28.5	3.10
FK17-06	140/-75	141.0	6.0	100.0	94.0	0.51	1.03	.10
 Including			46.0	60.0	14.0	2.91	5.20	.60

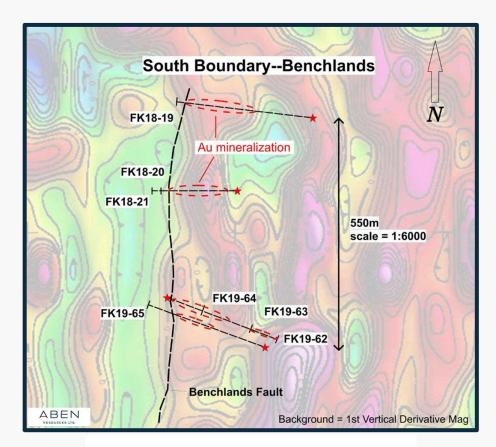


Drill Hole	Dip	Depth (m)	From (m)	To (m)	Length (m)	Gold (g/t)	Silver (g/t)	Copper (ppm)
FK18-10			61.0	74.0	13.0	3.9	4.0	6184
— Including			64.0	65.0	1.0	4.6	6.8	12000
			65.0	66.0	1.0	38.4	35.6	57800
FK18-10			84.0	88.0	4.0	22.0	22.4	1667
— Including			85.0	86.0	1.0	87.3	84.4	4490
FK18-10			114.0	124.0	10.0	38.7	2.9	916
— Including			114.0	120.0	6.0	62.4	4.3	813
			118.0	119.0	1.0	331.0	21.5	1040
FK18-10			183.0	189.0	6.0	8.2	1.4	1066
— Including			185.0	186.0	1.0	48.4	5.5	3900

South Boundary

Gold mineralization defined by drilling over strike length exceeding 500m associated with the Benchlands Fault, which parallels the Forrest Kerr Fault (left side of photo).

- Benchlands Fault is poorly defined at surface toward the north due to scree cover (may be southern extension of Nelson Creek Fault Zone found at North Boundary).
- Drilling at South Boundary encountered sediment-hosted rift-related VMS style mineralization within rocks analogous to the Eskay Creek precious metal deposit, located 30 km to the southeast of Forrest Kerr



Benchlands Fault parallels the Forrest Kerr Fault

INVESTOR QUESTIONS

Riley Trimble President & CEO

Telephone 604-416-2978

Toll Free 1-800-567-8181

Email info@abenrminerals.com

Head Office

Suite 1610 – 777 Dunsmuir Street Vancouver, British Columbia Canada, V7Y 1K4

